City Council Work Session R.1 January 6, 2025

C

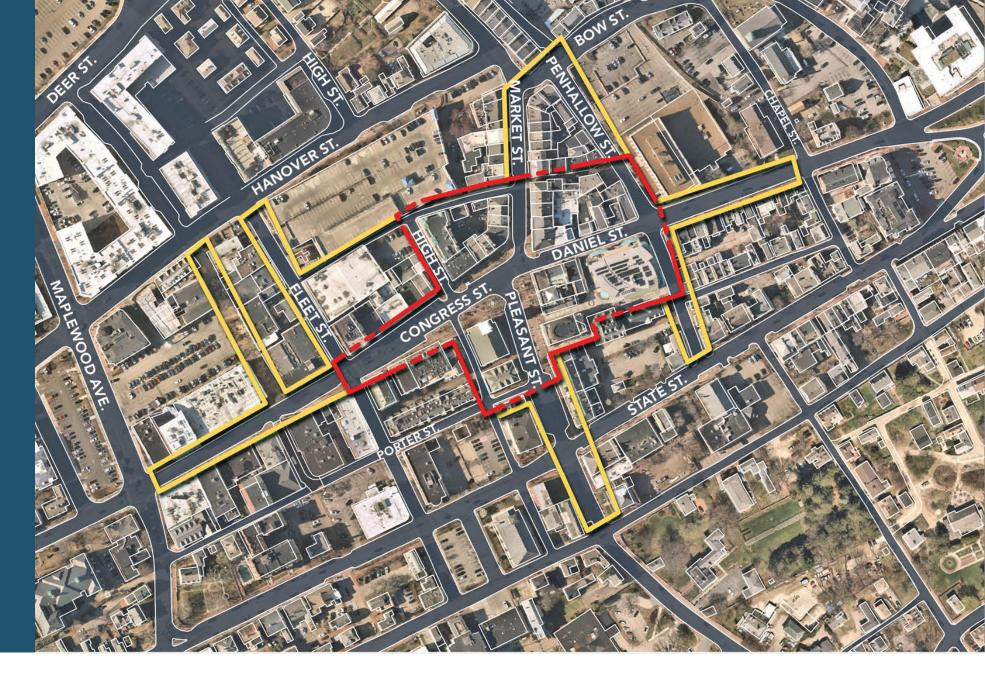
•

, M






- Introduction
 Master Plan Process
 Initial Findings
 Concept Development
- 4. Concept Development















Master Plan:

Setting the stage for future improvements

Per City Request for Proposals (RFP)

- Market Square...'due for an upgrade'
- Develop a plan that addresses publicly accessible spaces (Public Realm) Streets, Sidewalks, Alleyways, Public Parking, etc. \bigcirc
- Create a "Shared Public Conceptual Vision Plan"
- With recommendations regarding expanded areas for:
 - Outdoor dining •
 - Expanded universal accessibility







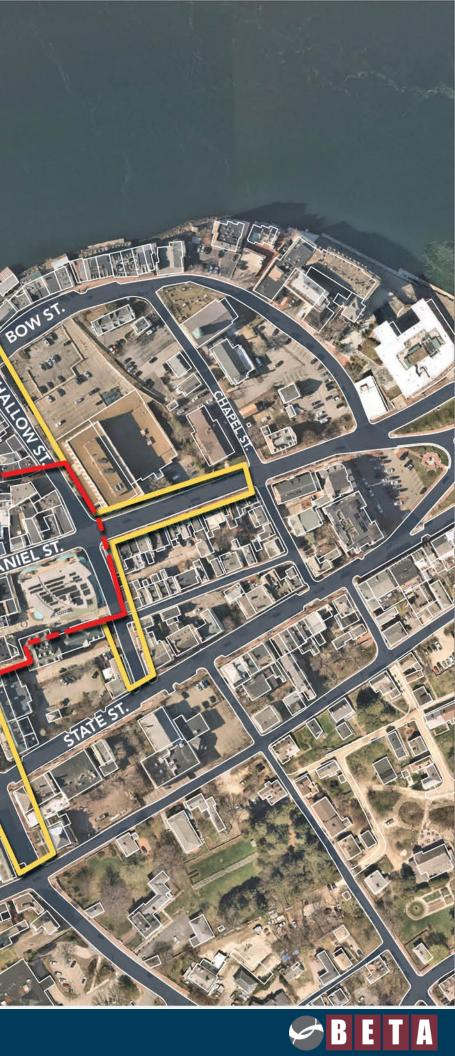
PROJECT AREA

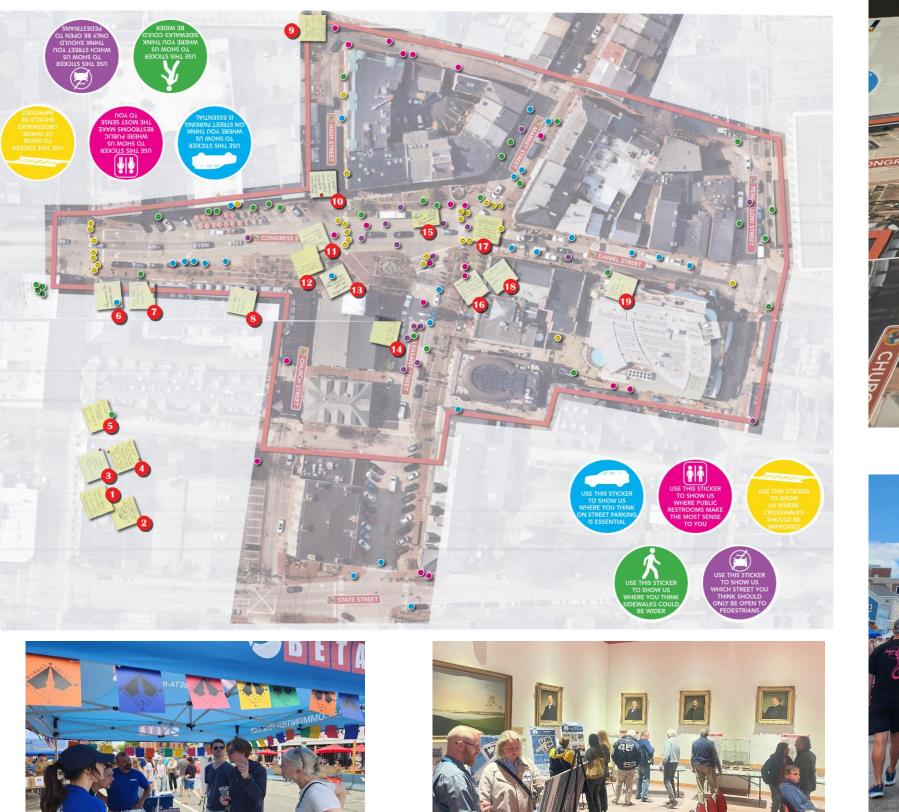
OUTDOOR DINING STUDY AREA




MARKET SQUARE MASTER PLAN

25










Public Engagement- Workshops, Farmers Market Pop-Ups, Market Square Day, Online Questionnaire & Working Group





Public Realm Place stickers on the images of precedent ideas that you would like to see incorporated in Market Square.

VOTE FOR YOUR TOP 3





Where do you spend the most time in Market Square?





City of Portsmouth, NH

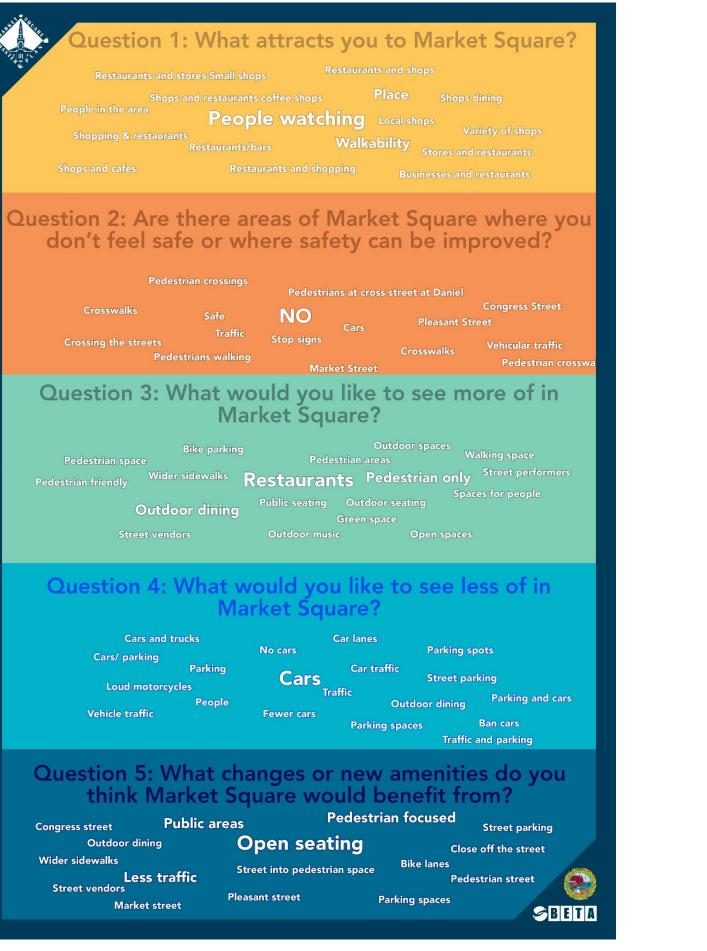


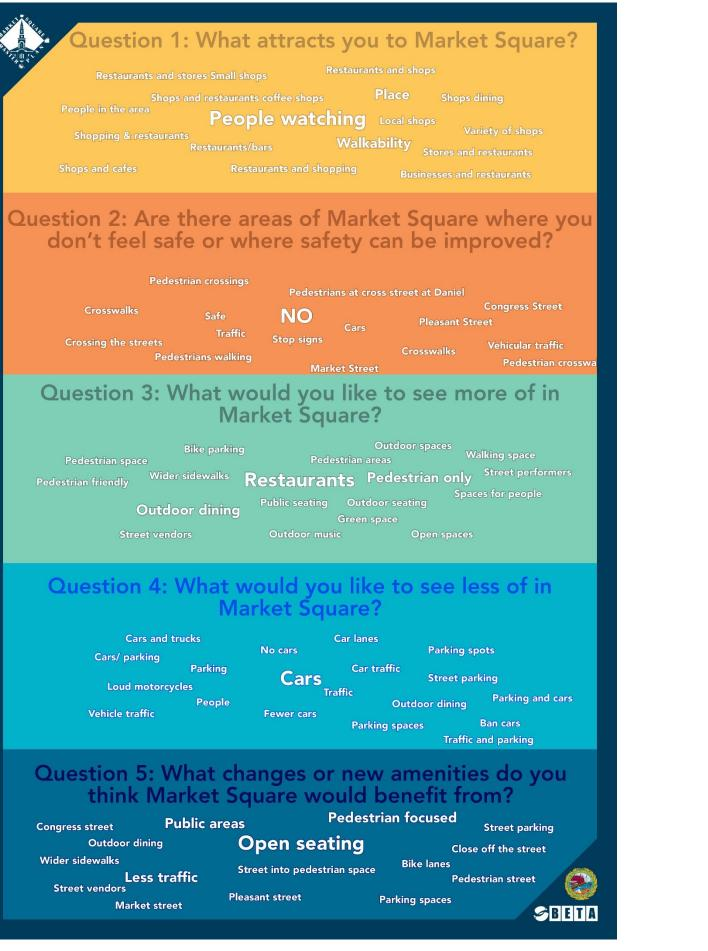


General Input

- **People are important** A place for people
- **Details Matter**
 - Crosswalks Greenspace **Public Seating** Wider sidewalks Integrated outdoor dining **Performance Space/Art**
- **Cars are overwhelming at times**
- **Balance functional considerations**
- **More public seating/dining**













Market Square Master Plan **General – Synthesizing Public Input**

- 1. Sense of loss of Market Square as a community gathering space, in instances some expressed a loss of community feel, observations that community services & businesses in the Market Square area are limited.
- Sense of privatization of the Public Realm in and around the Square. 2.
- Growing concern that families with young children have limited 3. attractions/things to do in Market Square.
- Concern over vehicle congestion, safety, noise and pollution. 4.
- Concern over the possible elimination of vehicles entirely: 5. There are residents & businesses that need 24/7 access.
- Multi-modal alternatives need consideration & greater integration. 6.





Market Square Master Plan **Specific – Synthesizing Public Input**

- Maintain the character of the Square. 1.
- Improve sidewalks: Surfaces, Walkability. 2.
- Enhance pedestrian crossings. 3.
- Reduce vehicular conflict and confusion. 4.
- Balance vehicular access, parking, deliveries & loading. 5.
- Create flexible management for street openings and closures. 6.
- 7. Enhance Public realm
 - Enhance /Improve Fountain/Water feature
 - Improve wayfinding /signage
 - **Improve or create Public Restrooms**
 - **Increase Street Trees**
 - **Enhance Lighting**
 - Improve/Create public art/performance space
 - Expand public seating and outdoor dining



Re-visiting the Original Market Square Master Plan

- 1. Improve Lighting
- 2. Enhance Sidewalk Areas
- 3. Improve crosswalks
- 4. Enhance Fountain







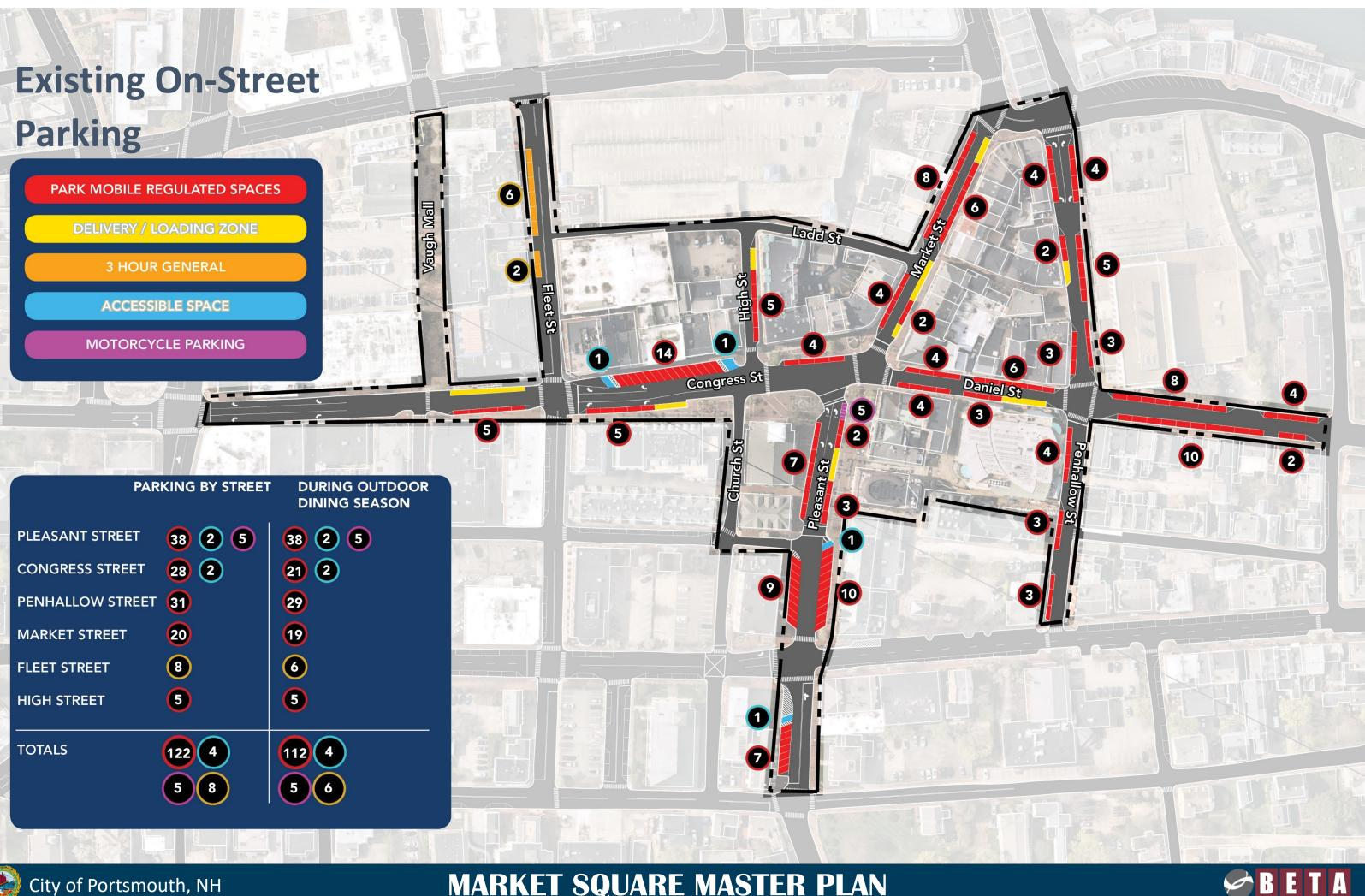
Market Square Master Plan **Initial Recommendations**

- Reduce pavement widths to eliminate driver confusion. 1. Emphasis on Congress St. as two lanes and Pleasant St. corridor.
- Create consistent vehicular travel experience where possible 2.
- Eliminate one left turn lane from North-bound Pleasant St. 3.
- Re-set curbing flush in areas, expand sidewalk materials 4.
- Enhance crosswalks widths, alignments, materials 5.
- 6. Expand sidewalk areas for dining, street trees.
- Realize Public Realm opportunities on north side of Congress Street 7.
- Employ removeable bollards for flexible street closure for predictable closure 8. of streets, create programmatic management options.
- Explore deliveries & loading spaces that flex to sidewalks and parking. 9.
- 10. Hanover St. Garage w/enhanced wayfinding it can do more: Public Restrooms – Convenient and welcoming, Bike/Scooter Storage



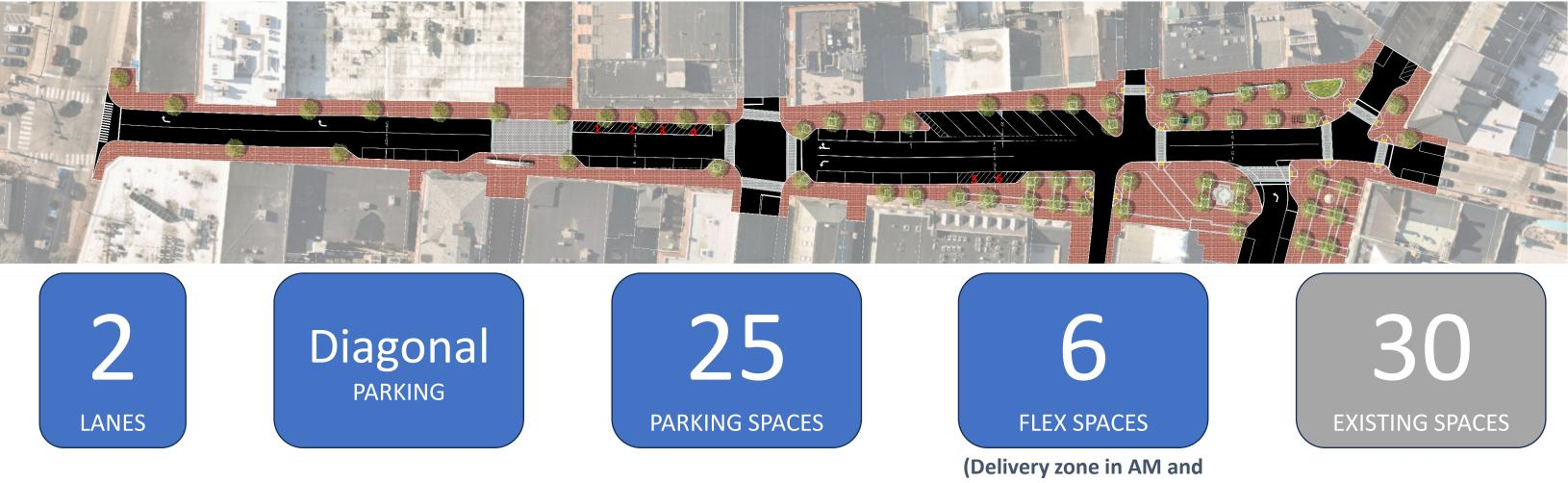


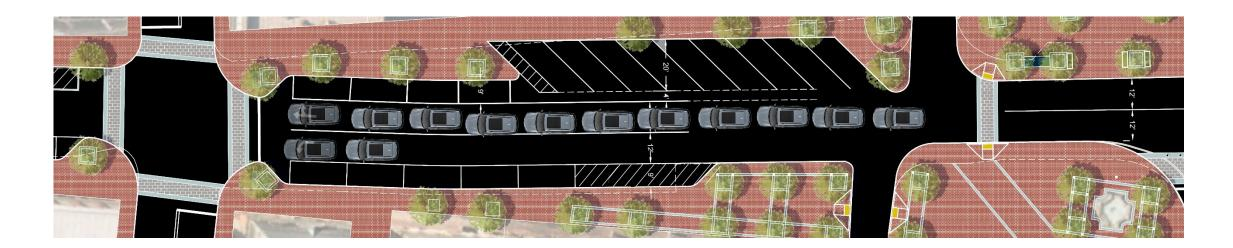






Congress Street Initial Studies – Concept 1





MARKET SQUARE MASTER PLAN





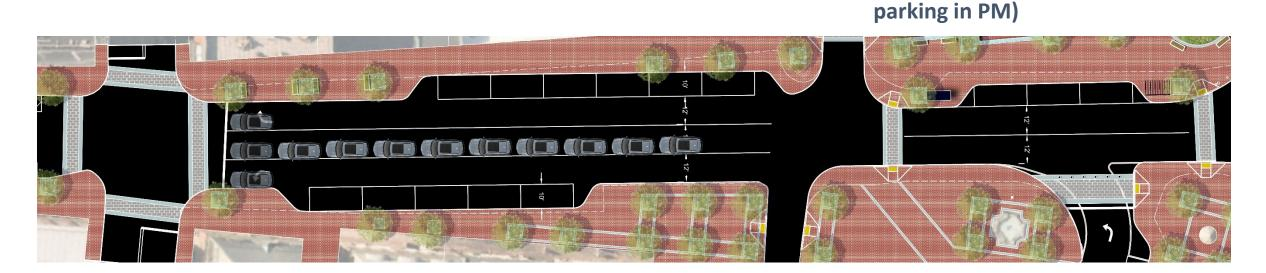
parking in PM)



Congress Street Initial Studies – Concept 2









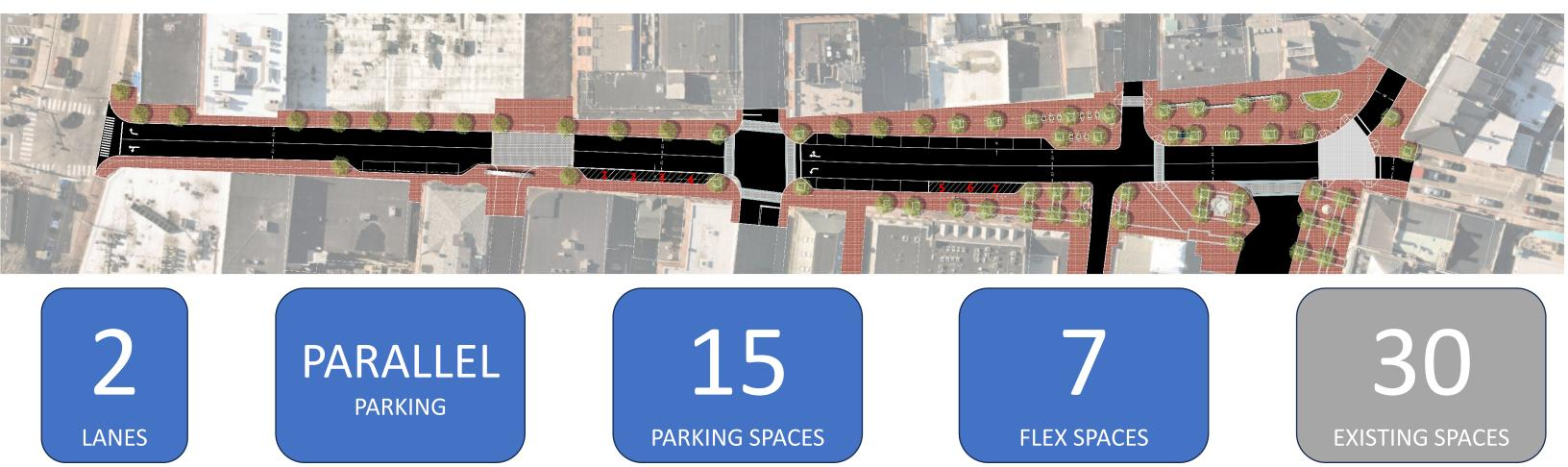








Congress Street Initial Studies – Concept 3



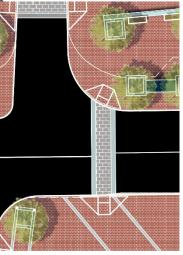
å å f

MARKET SQUARE MASTER PLAN





(Delivery zone in AM and









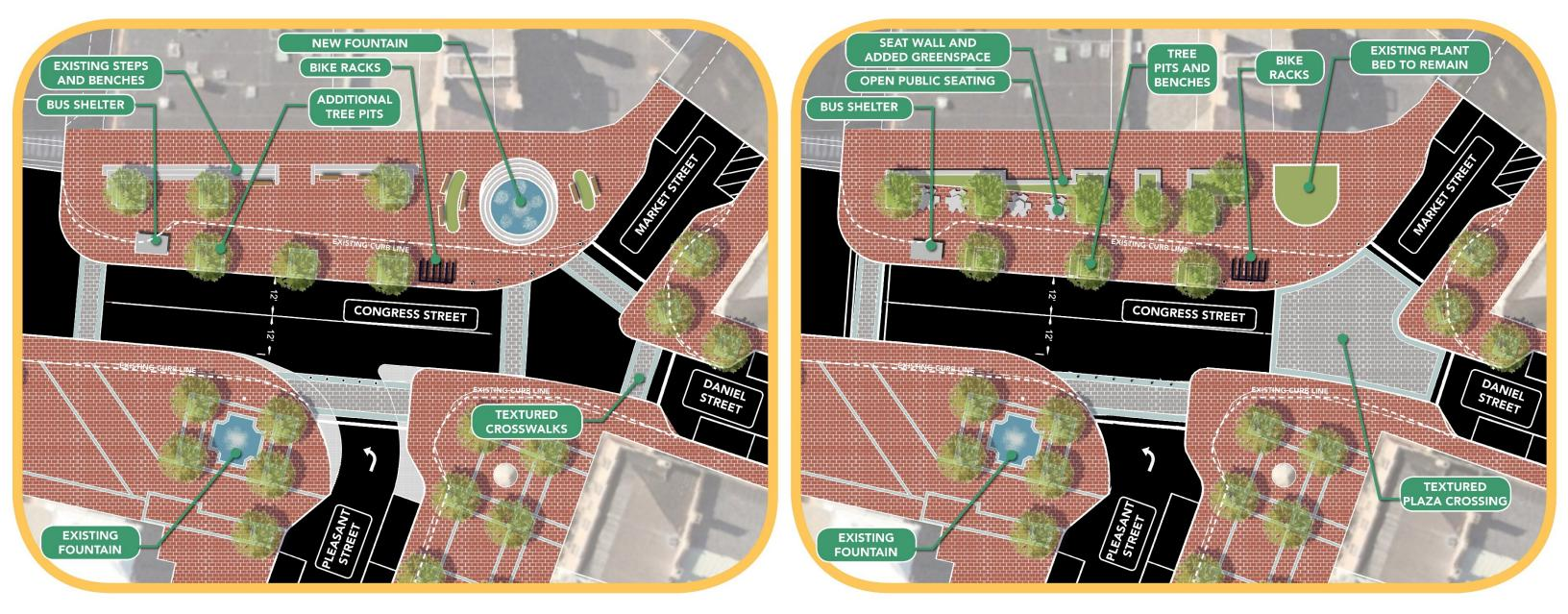






Congress Street Initial Studies Detail

STUDY 1





MARKET SQUARE MASTER PLAN

STUDY 2



Congress St. existing conditions MARKET SQUARE MASTER PLAN





Congress St -concept with additional seating

MARKET SQUARE MASTER PLAN



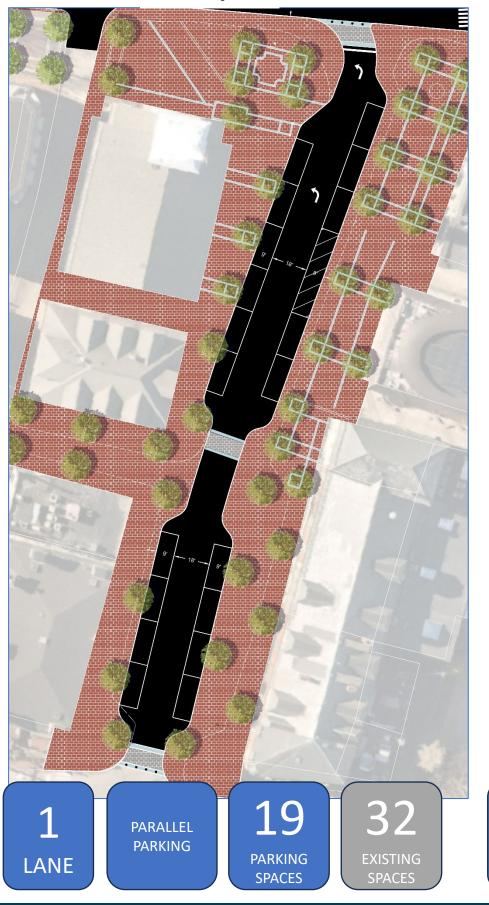
0



Pleasant Street Studies

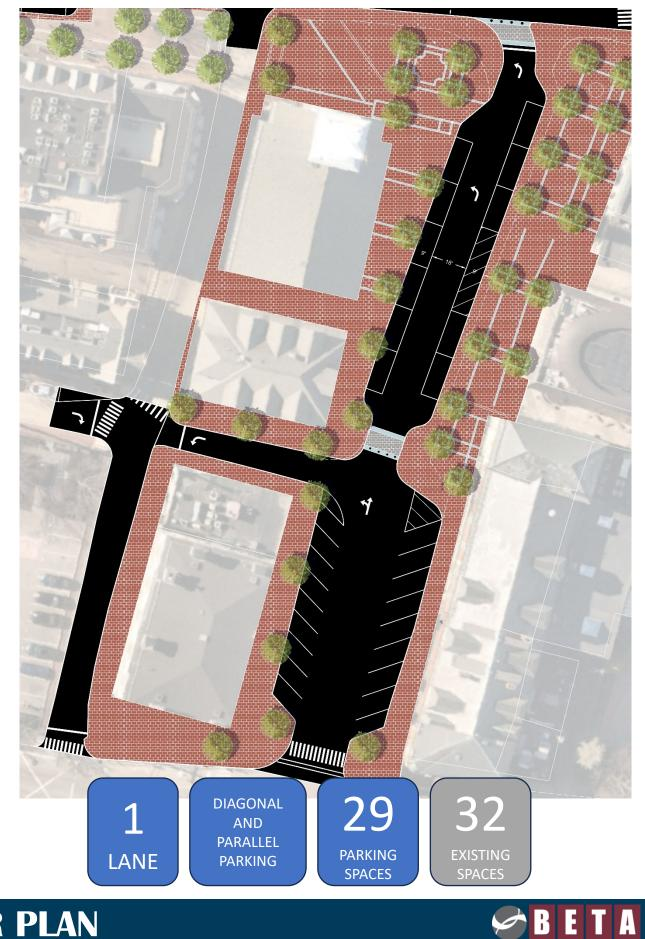
Study 1

Study 2



🛃 City of Portsmouth, NH





MARKET SQUARE MASTER PLAN

Study 3

Penhallow Street Studies

Penhallow North: Study 1

Penhallow North: Study 2




🛃 City of Portsmouth, NH



MARKET SQUARE MASTER PLAN

Penhallow South



Market Street



MARKET SQUARE MASTER PLAN



City of Portsmouth, NH





Fountain/ Water Feature

Existing Fountain



Increase visual qualities, consider interactive features such as lighting, and water jets.




City of Portsmouth, NH

MARKET SQUARE MASTER PLAN



Enhanced Fountain

Paving/Surface Treatments



Continue use of authentic and traditional surface materials with high attention to detail



City of Portsmouth, NH



Removable & Fixed Bollards



Incorporate removable & fixed bollards, bollard and chain system in appropriate areas to guide pedestrian movement as well as frame vehicular traffic patterns







Seating

Create space for additional open public seating and dining facilities







Site Amenities



Increase existing street tree pit size Expand shade trees other plantings



MARKET SQUARE MASTER PLAN

Improve bike rack locations



Lighting



Explore techniques to improve efficiency of distribution & amount of light output from period fixtures





Congress St. existing condition MARKET SQUARE MASTER PLAN



Life





Concept with Congress St. reconfigured MARKET SQUARE MASTER PLAN



Lite good



USE THIS STICKER TO SHOW US WHERE YOU WOULD LIKE TO SEE MORE OUTDOOR DINING



Workshop 1 - Board 7 of 8



City of Portsmouth, NH

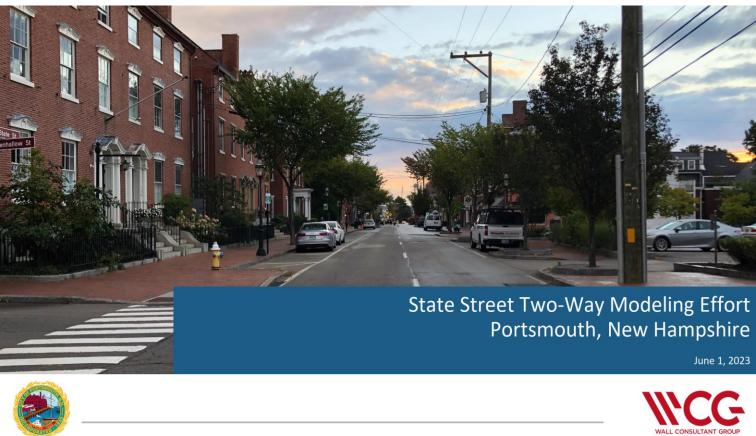
Related Initiatives & Studies

- 1. State Street – Two-way Concept
- 2. Parking Utilization Study
- 3. **Climate Action Plan**
- **Bicycle & Pedestrian Plan** 4.

City of Portsmouth **Parking Utilization** Study Update

CITY COUNCIL WORK SESSION September 23, 2024



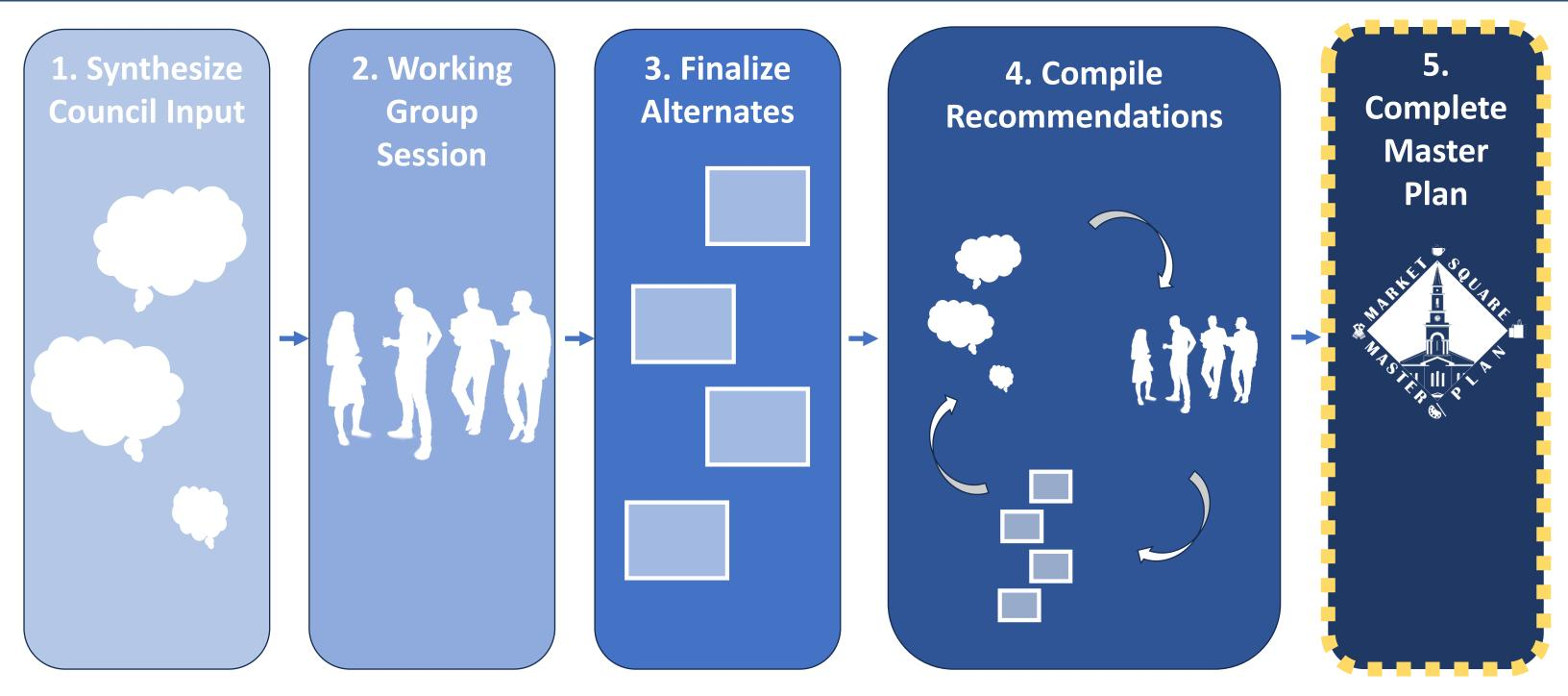








Next Steps











Arek Galle RLA, AICP **Project Manager BETA Group Inc.**

Jeff Maxtutis Transportation Planner BETA Group Inc.



MARKET SQUARE MASTER PLAN

Thank You!

